Future Challenges:

<u>Monitoring and Prediction</u> of the Earth's Climate

Kevin E. Trenberth! NCAR Berrien Moore U. NH Tom Karl NCDC, NOAA Carlos Nobre CPTEC, INPE:

CLIVAR 2004 conference



The climate is changing: It is likely to continue to change! Regardless of the success of mitigation actions:

We need a comprehensive information system to: Observe and track the climate changes and forcings as they occur.

Analyze global products (with models)

- Understand the changes and their origins
- □ Validate and improve models
- □ Initialize models; predict future developments
- Assess impacts regionally: on environment, human activities and sectors such as agriculture, energy, fisheries, water resources, etc.

Such a system will be invaluable regardless of

<u>In the future what kind of a climate information</u> <u>system might we have?</u>

Major technological advances occurring now!

Observations: exciting new satellites and instruments, in situ (e.g. McPhaden et al.session 1) Computers: e.g., Earth Simulator- many TFlops Assimilation:

- atmosphere (Simmons et al., this session)
- ocean (Stammer et al., this session)
- coupled ??

Modeling:

Earth system at high resolution (few km globally) (Matsuno et al., this session)



Major technological advances occurring now!

But they do <u>not</u> make for a climate observing system.

Some Issues:

- Developing observations for climate
 satellites change and drift in orbit
- Establishing climate data records
- > Handling screeds of data
- > Stewardship and archival of data
- Access to data
- Reanalysis of observations
- > Developing new parameterizations



We know what is needed.

How can we get there from here?

There appear to be opportunities, but...



<u>Climate Data Records are needed.</u>

- Most observations are instrument and platform dependent
- Observations must be of known quality.
- Preferably the quality is high
- However consistency and continuity are vital
- Calibration is essential
- Analysis and integrated assessment of observations is a vital part of the system
- Uncertainty or error analysis

We need some "<u>benchmark</u>" observations: absolute accuracy, independent of instrument and platform.

Satellite Radio Occultation Temperatures

Radio occultation measurements are robust to changes in satellites and instrumentation on satellites: gives temperatures above 6 km.

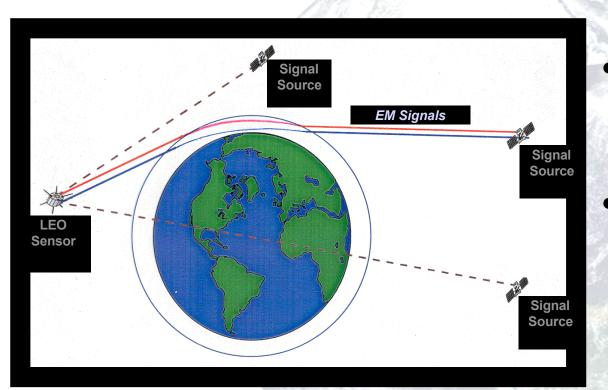
"If we had had RO during the '80s and '90s there would not have been this huge controversy over the MSU **templepeture record."** R. Anthes 2003 Measurement: excellent long term stability, all weather Good vertical resolution ~100 m Global, fairly uniform, coverage Diurnal cycle coverage Millions of observations (beats down noise) Can calibrate, validate, and combine with IR and MSU sensors Horizontal representativeness of ~200-300 km: excellent for climate

Disadvantages:

7

Measures time delay: refractive index, depends on T and moisture

GPS Radio Occultation Methods: How they work

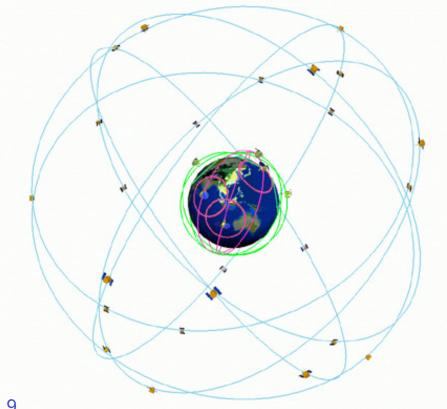


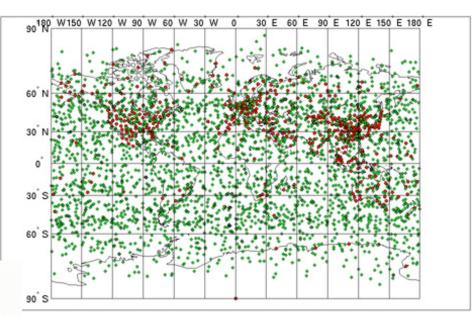
- Exploit extinction and/or refraction of electromagnetic signals along limb paths
- Signal is retarded or bent by atmosphere giving a phase or Doppler shift that is measured very accurately with signal amplitude by the GPS receiver aboard the low-Earth orbiting satellites

NCAR

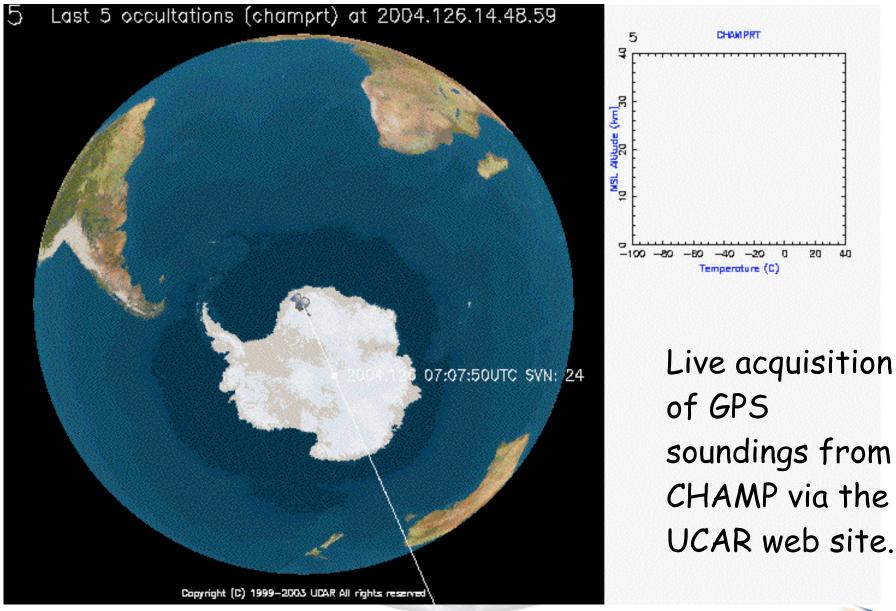
GPS Radio Occultation

Constellation of GPS satellites (outer) and low earth orbiters which use occultation to make soundings as they rise and set.





Current global coverage of instruments launched via radiosondes each day (in red) with the expected coverage from the 6 satellite COSMIC network in a 24hour period (in green) in 2005.





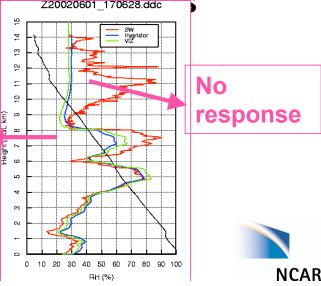
We need a much better baseline of high quality soundings approaching absolute accuracy:

"Reference sonde" network

- temperature (3 thermister, redundant, radiation adj.)
- water vapor (chilled mirror?) :Operational sondes not responsive for humidity below about -20°C)
- ozone, other sensors



- Anchors analyses
- Provides continuity
 Viz and Vaisala
 vs prototype
 ref. sonde
 Wang et al.



Domain	Essential Climate Variables
Atmospheric (over land, sea and ice)	Surface:Air temperature, Precipitation, Air pressure, Surface radiation budget, Wind speed and direction, Water vapor.Upper-air:Earth radiation budget (including solar irradiance), Upper-air temperature (including MSU radiances), Wind speed and direction, Water vapor, Cloud properties.Composition:Carbon dioxide, Methane, Ozone, Other long-lived greenhouse gases, Aerosol properties.
Oceanic	Surface:Sea-surface temperature, Sea-surface salinity, Sea level, Sea state, Sea ice, Current, Ocean color (for biological activity), Carbon dioxide partial pressure.Sub-surface:Temperature, Salinity, Current, Nutrients, Carbon, Ocean tracers, Phytoplankton.
Terrestrial	River discharge, Water use, Ground water, Lake levels, Snow cover, Glaciers and ice caps, Permafrost and seasonally-frozen ground, Albedo, Land cover (including vegetation type), Fraction of absorbed photosynthetically active radiation (FAPAR), Leaf area index (LAI), Biomass, Fire disturbance. 2 nd GCOS Adequacy Report


A vision for the future

Atmosphere:

Includes (not complete):

- Hourly precipitation: intensity, frequency, amount: from gauges, remote sensing rates (radar, satellite: GPM?).
- ✓ Few regular radiosonde stations
- ✓ Sparse network of ~40 "reference sondes" for satellite calibration and climate monitoring, and UT water vapor plus ozone and other constituents
- Co-located with regular sondes to give full temporal sampling
- ✓ GPS RO (COSMIC+) for temperatures above 500 mb
- ✓ IR and microwave soundings (T and water vapor)
- ✓ Ground based GPS column water vapor network





A vision for the future







- ✓ A backbone of expanded ARGO array of floats with multiple sensors
- ✓ Satellite based:
 - ✓ Altimetry
 - ✓ Scatterometry
 - ✓ Ocean color
 - ✓ Salinity
 - ✓Precipitation✓SST
 - ✓ Some surface fluxes
- ✓ Moored buoys
- ✓ XBTs










NCAR

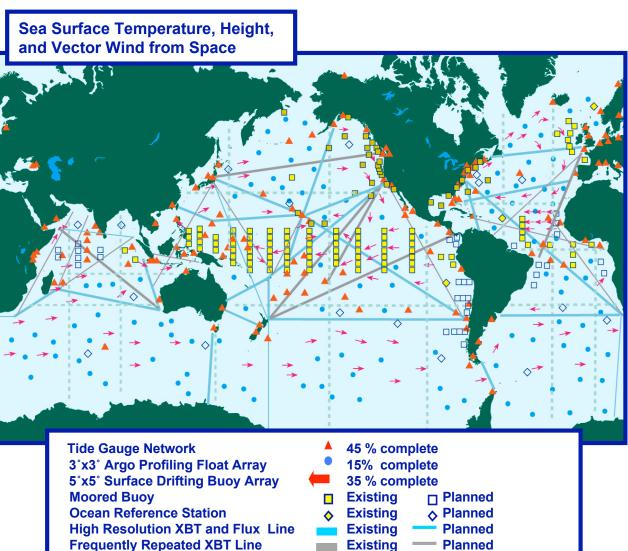
This builds upon the proposed initial ocean observing system











Carbon Inventory & Deep Ocean Line Survey 1.5 lines/year, 50 % funded









Mike Johnson (NOAA)

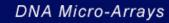
<u>A vision for the future:</u> Land and carbon

<u>Need enhancements in several areas via remote</u> <u>sensing and in situ</u>

Key variables:

River discharge, Water use, Ground water, Lake levels, Snow cover, Glaciers and ice caps, Permafrost and seasonally-frozen ground, Albedo, Land cover (including vegetation type), Fraction of absorbed photosynthetically active radiation (FAPAR), Leaf area index (LAI), Biomass, Fire disturbance.







Chem-Lab on a chip









Vapor Detector

Minirhizotron Array



Micro-weather Stations



Multiparameter Soil Probes



Instrumenting the Environment







Organism Tracking & Sensing



E-nose



Smart Sensor Web



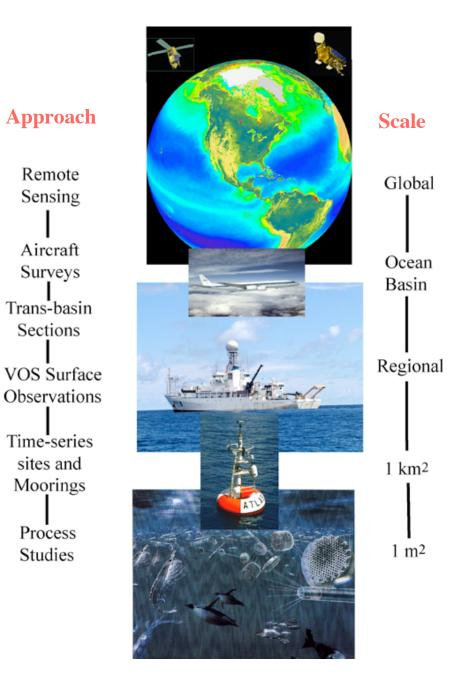
Remote sensing: changes in landscape



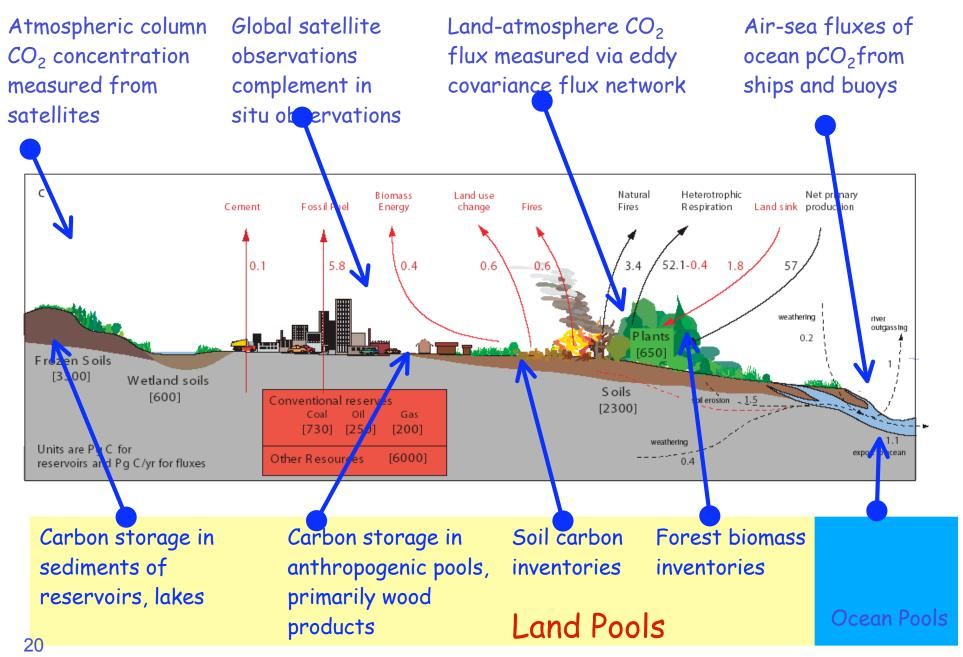
SPOT 5 image of Iguacu, Brazil - September 2002

The Carbon System

The sources and sinks and controlling processes will only be determined within an integrated approach where point-wise in situ surface measurements can be scaled up using global satellite datasets and models, and then constrained and verified by atmospheric CO₂ concentration measurements.



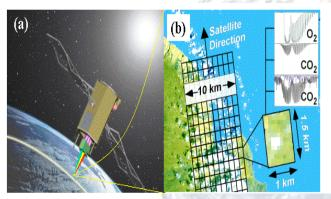
Surface Fluxes



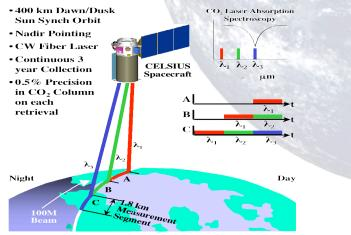
Space based measurements of Atmospheric CO₂

- Advantage of dense, repetitive coverage
- Column integrated sampling
- IR and NIR sensors

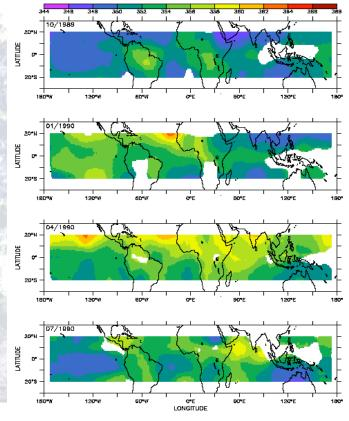
2007 : OCO NIR passive



Future : NIR active



Present: IR HiRs (Below), IASI, AIRS NIR : SCIAMACHY-Glint





Need more comprehensive climate observations:


THE NEED FOR A SYSTEMS APPROACH TO CLIMATE OBSERVATIONS

BY KEVIN E. TRENBERTH, THOMAS R. KARL, AND THOMAS W. SPENCE

Because climate is changing, we need to determine how and why. How do we best track and provide useful information of sufficient quality on climate?

Bulletin of the American Meteorological Society:

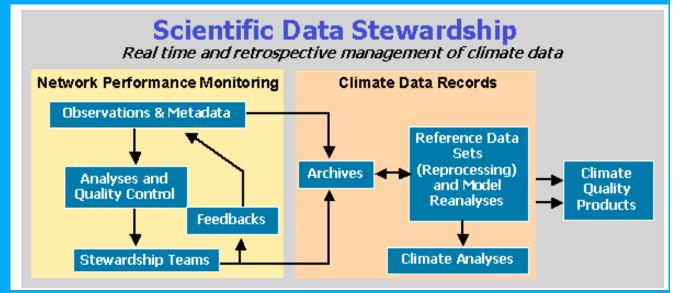
November 2002, 83, 1593-1602



Observing system means a comprehensive approach, including

- Climate observations from both space-based and in situ platforms taken in ways that address climate needs and adhere to the ten principles outlined by the NRC (1999).
- A global telecommunications network and satellite data telemetry capacity to enable data and products to be disseminated.
- A climate observations analysis capability that produces global and regional analyses of products for the atmosphere, oceans, land surface and hydrology, and the cryosphere.
- Four dimensional data assimilation capabilities that process the multivariate data in a physically consistent framework to enable
- production of the analyses: for the atmosphere and oceans, land surface etc.
 Global climate models that encompass all parts of the climate system and which are utilized in data assimilation and in making ensemble predictions.
- A climate observations oversight and monitoring center that tracks the performance of observations, the gathering of the data, and the processing system. This center must have resources and influence to fix problems and be a prominent climate voice when observational systems are established, such as for weather purposes or in establishing requirements for instruments on satellites.

Stewardship of the data is needed:



Essential infrastructure has to be established to ensure the integrity and continuity of the observations, their analysis into products, and links to modeling and research activities.

Needed: a central facility with oversight of the **health of the observing system** and resources and authority to build and sustain a climate observing system operating under the guideline principles.

Trenberth et al 2002 BAMS

Reprocessing and Reanalysis

Given the continuing improvement in our understanding of climate observations and the need for long time series, reprocessing is a hallmark of every climate observing system.

NOAA Climate and Global Change WG report, April 1-3 2003. Ongoing Analysis of the Climate System: A Workshop Report



August 18–20, 2003 Boulder, CO Sponsored by NOAA, NASA & NSF

Attribution

One area of major growth should be developing the ability to not only **track** climate anomalies but also to **attribute** them on multiple time scales to: >external forcings (solar, volcanoes, atmospheric composition)

- internal forcings (e.g., ENSO, SSTs and ocean heat content, soil moisture anomalies, state of vegetation, sea ice)
- >natural variability (essentially unpredictable)

This requires an **operational** numerical experimentation program running ensembles of



Global increases in SST are not uniform. Why?

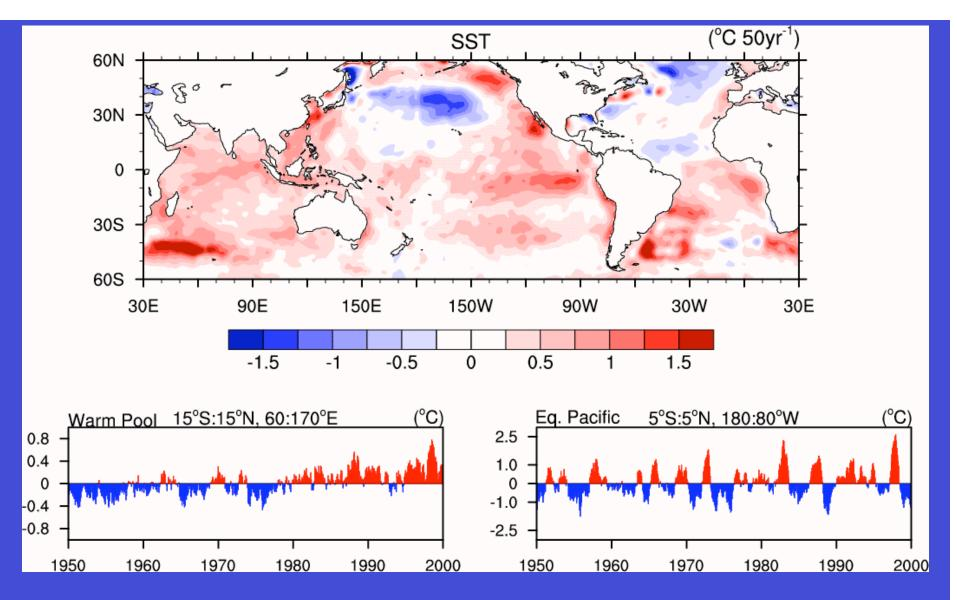
Surface Temperature Anomaly (°C) 2003 Annual Mean .51



relative to 1951-80 mean GISS

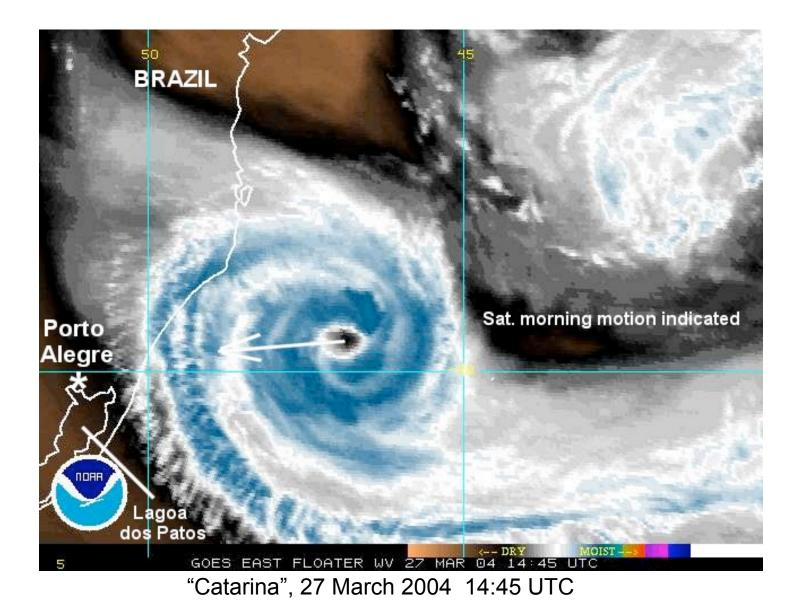
- Coupling with atmosphere
- Tropical Indian Ocean has warmed to be competitive as warmest part of global ocean.
- Tropical Pacific gets relief owing to ENSO?
- Deeper mixing in Atlantic, THC.

Relates to ocean uptake of heat, heat content & transport. This pattern is NOT well simulated by coupled models!



Trends 1950-1999. Time series of monthly SST anomalies over the equatorial Indian and western Pacific Oceans (lower left) and eastern equatorial Pacific Ocean (lower right). Courtesy J. Hurrell et al. 2004. 28

First observed hurricane in the South Atlantic? Is it natural variability or a changing climate?



Models have improved

Several atmospheric models can simulate major changes:

- the Sub-Sahara African drought beginning in the 1960s, (e.g. Giannini et al 2003)
- the "Dust Bowl" era in North America in the 1930s, (e.g. Schubert et al 2004)
- trends in the North Atlantic Oscillation, (e.g. Hurrell et al 2004)
- other large-scale persistent droughts (e.g. Hoerling and Kumar 2003)
- · ENSO effects

given the predict these evolutions? (Not so

far). But there is hope that they will improve. In any case models should show some skill simply based on the current state, when it becomes well known and properly assimilated into models:



The <u>challenge</u> is to better determine:

- 1) how the climate system is changing
- 2) how the forcings are changing
- 3) how these relate to each other
- 4) what they mean for the immediate and more distant future
- 5) seamless predictions on multiple time scales
- 6) attribution of anomalies to causes
- 7) how to use this information for informed planning and decision making
- 8) how to manage the data and reanalyze it routinely
- 9) how to disseminate products around the world
- 10) how to interact with users and stakeholders and add regional value







Saturday, June 05, 2004

G8 Proposal:

Focused on need for observations but really with a vision for an Earth Information System. Implies need for analysis and reanalysis: indeed a complete system:

Implementation being developed: a system of systems to be implemented in rest 10 years Dian and a set 17 nations in April 200 EARTH

GEO-4 Information 22 to 23 April 2004 *

Science, Vol 304, Issue 5671, 661, 30 April 2004 EARTH OBSERVATION: Summit Pledges Global Data Sharing Dennis Normile, TOKYO—

Representatives from 47 nations have endorsed a 10-year plan to share Earth-observation data, identify gaps in observational efforts, and come up with ways to fill them.

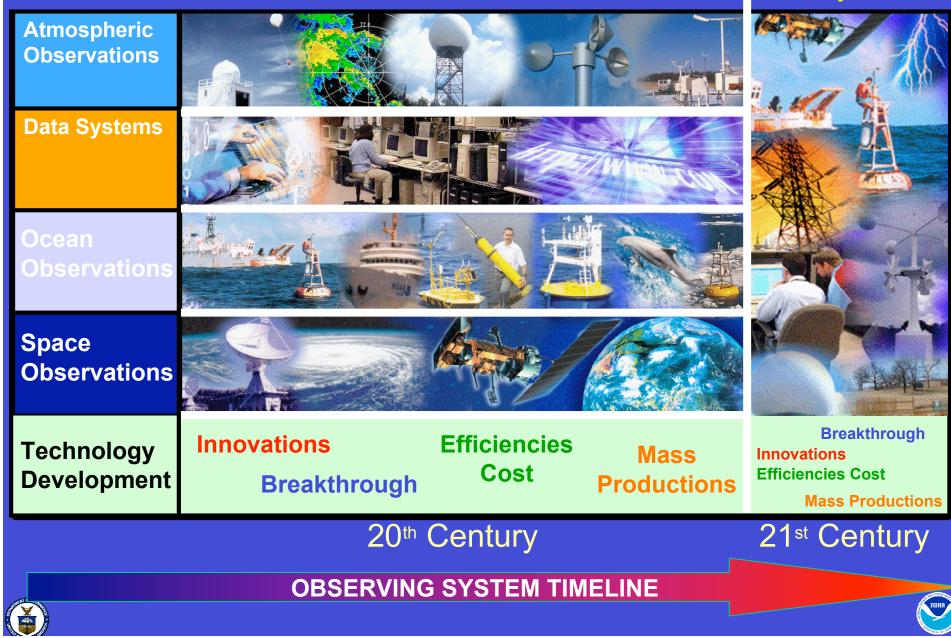
The idea behind the Global Earth Observation System of Systems, is straightforward: Dozens of observational systems are now generating reams of data that could be far more powerful if they were combined and widely disseminated. But achieving that goal means overcoming major technical and political hurdles.

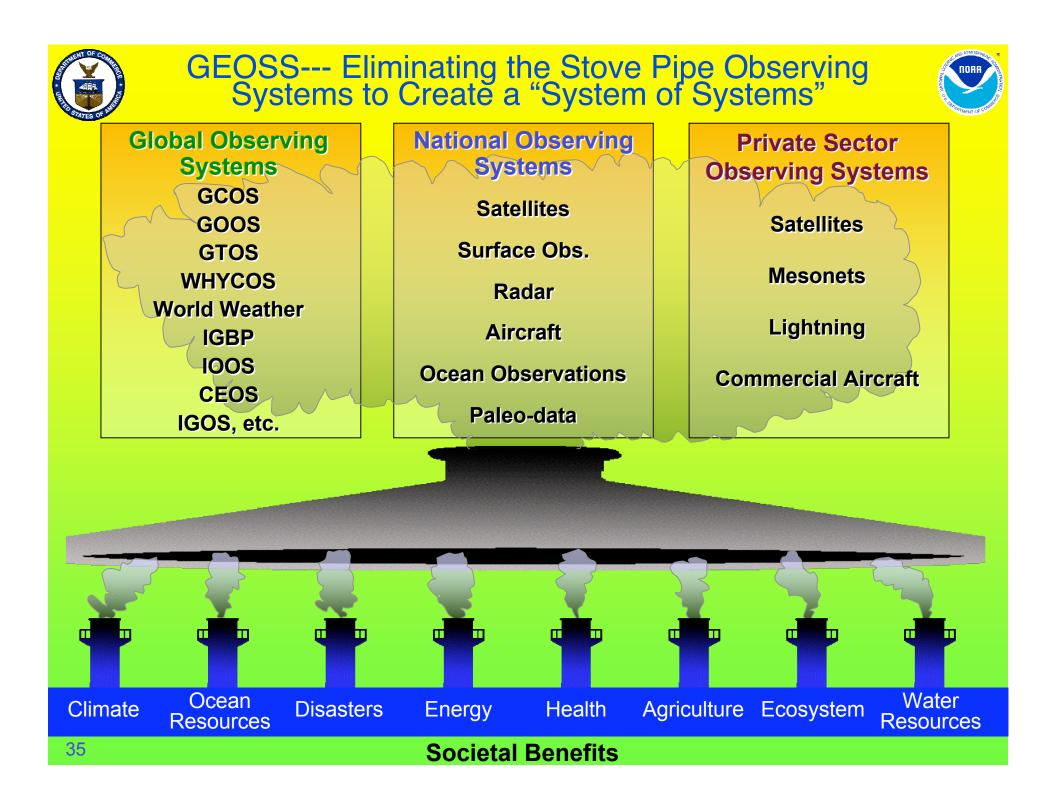


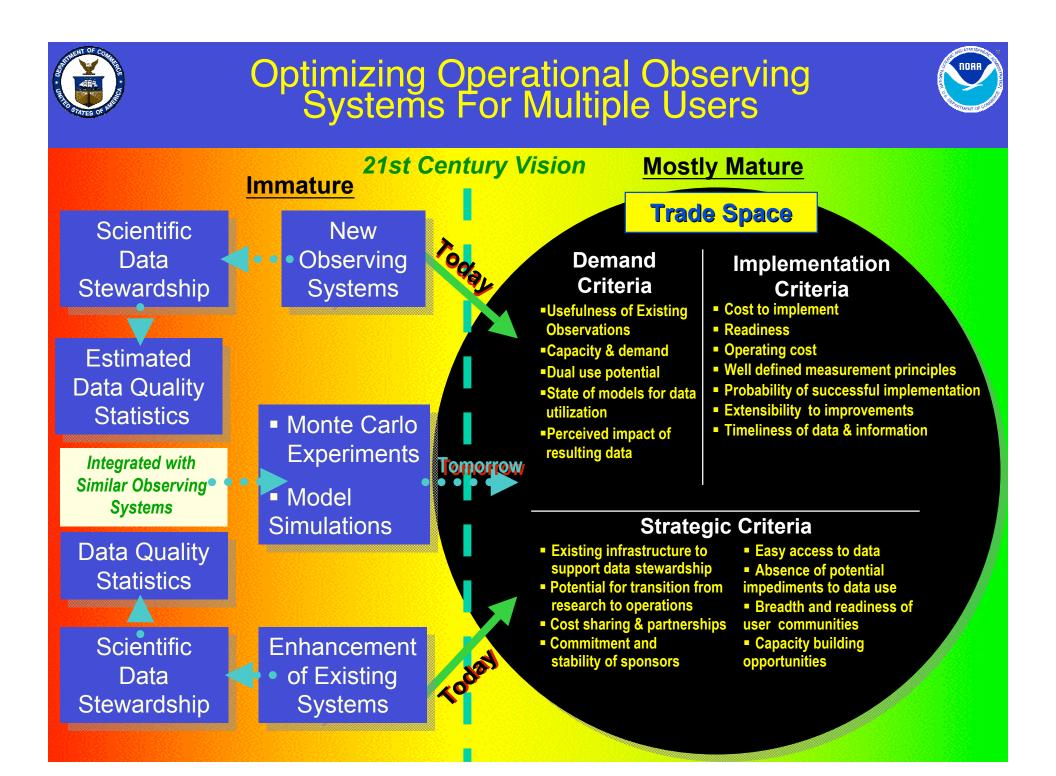
Global Earth Observations


Discipline Specific View

Whole System View











Climate is global. COPES will:

- Provide a framework for ensuring collaboration among nations and synergy across projects and activities
- Build new tools to describe and analyze climate variability and change, and their combined effects
- > Assess why these effects are occurring
- Build improved and more comprehensive climate system models
- Make climate predictions of greater utility from weeks to centuries and on global to regional scales
- Enable improved climate change assessments:
 On effects of humans
 - > Changes in extremes
 - > Tmnacte on water recourse



